

sirgar.llyw.cymru carmarthenshire.gov.wales

Annwyl	Gyngl	norydd,

PWYLLGOR CYNLLUNIO - DYDD MAWRTH, 19EG RHAGFYR, 2023

Gweler yn amgaeedig, yr atodiadau a cynlluniau ar gyfer y cyfarfod uchod.

Rhif ar yr Eitem Agenda

3. PENDERFYNU AR GEISIADAU CYNLLUNIO (Tudalennau 3 - 130)

Yn gywir,

Wendy Walters

Prif Weithredwr

Amg.

Prif Weithredwr, Neuadd y Sir,
Caerfyrddin, Sir Gaerfyrddin SA31 1JP
Chief Executive, County Hall,
Carmarthen, Carmarthenshire SA31 1JP





Cyngor Sir Caerfyrddin Carmarthenshire County Council

ATODIAD ADDENDUM

Adroddiad Pennaeth Lle a Chynaliadwyedd Lle a Seilwaith

Report of the Head of Place and Sustainability
Place and Infrastructure

19/12/2023

I'W BENDERFYNU FOR DECISION



Application No	PL/03279
Proposal	Demolition of the existing food store to facilitate residential redevelopment, together with associated vehicular and pedestrian accesses, car parking, amenity areas, cycle and bin stores, landscaping and ancillary development: site preparation, clearance, treatment, re-profiling and the installation of new services and infrastructure
Location	Lidl Supermarket, Priory Street, Carmarthen, SA31 1LS

Details

Consultations

The Head of Environmental Infrastructure (Highways) - Has no objection subject to the conditions set out below.

Natural Resources Wales - Has no objection to the amended plans.

Local Member(s) - Cllr John cannot make Committee so has a statement in lieu of speaking.

Appraisal

Built Heritage

The site was outside the Conservation Area when submitted, however has since been included and the amendments to the boundary were formally adopted December 2023.

Given the new status of the site within the Conservation Area, concerns have been raised over the roof light windows on the Priory Street block, the use of solar panels and the density and design of the rear blocks with the use of some flat roofs. There is also concern that there is insufficient detail on the plans regarding the fenestration.

Firstly, the roof light windows are necessary in order to allow sufficient light into the second floor apartments. It is noted that the initial scheme was higher and had larger windows, however the scale and height has been reduced in order to address heritage concerns. The consequence of reducing the height is that insufficient light levels were achievable to make the upper floor units habitable hence the additional windows. The use of conservation type roof lights needs to be weighed against the lowering of the ridgeline and making the proposal more subordinate to the Infirmary building.

Solar panels are proposed on roofs that face away from the highway. Whilst not a traditional feature within a conservation area, the proposal is for new build properties forming a new chapter in the history of the site rather than retro fitting on traditional buildings. The presence

on elevations away from the public highway is not likely to be detrimental to the historic character and amenity of the conservation area as a whole.

The design and density of the site has been carefully considered. It is noted that the site is lower density than the adjacent Infirmary site that is a mix of 2-4 storey accommodation with little amenity space. The proposal has 12 fewer units than the similar sized Infirmary site which included the conversion of the Listed Building so density varies across the site. It is also noted that the density is approximately half that of the sheltered scheme known as Ty Rhys which lies between the site and the Parade. The site has a communal garden surrounded by the apartment blocks which gives a green and attractive area for residents to enjoy. The density can not be lowered without the proposal being unviable given the extent of the archaeology work that is required. If the development fails, the archaeology will remain beneath the commercial building and the site will slowly degenerate so as to be detrimental to the historic character an amenity of the Conservation Area, so again a balance needs to be weighed.

The other matters such as windows and chimney design can be conditioned as below if permission is granted.

Highway Safety

The site is in a sustainable location and the layout accommodates the required number of parking spaces for residents. There is a shortfall for visitors, however the site is in close proximity to a large public car park. The Local Planning Authority accepted this justification for the former Infirmary site adjacent which accommodated significantly more units. A sustainability assessment has been submitted which justifies the reduction, along with a Travel Plan so the proposal is considered to be in accordance with Policy TR3. Appropriate conditions are set out below which are recommended to be imposed.

Conditions

Additional / Amended Conditions are recommended as follows:

Condition

The means of existing vehicular access into the site, as well as the existing Ghost Island right turn arrangement fronting the site on the A484 shall be permanently stopped up, and the public highway reinstated to the written approval of the Local Planning Authority and to the specification of the Local Highway Authority, prior to the new means of vehicular access herein approved, being brought into use.

Reason: In the interests if highway safety in accordance with Policy TR3.

Condition

The access, visibility splays and turning area required, shall be wholly provided prior to any part of the development being brought into use, and thereafter shall be retained unobstructed in perpetuity. In particular, no part of the access, visibility splays, or turning area, is to be obstructed by non-motorised vehicles.

Reason: In the interests if highway safety in accordance with Policy TR3.

Condition

The development herewith approved shall be operated strictly in accordance with the approved Travel Plan.

Reason: In the interests if highway safety in accordance with Policy TR3.

Condition

The parking spaces and layout shown on the plans herewith approved shall be provided prior to any use of the development herewith approved. Thereafter, they shall be retained, unobstructed, for the purpose of parking only. In particular, no part of the parking or turning facilities is to be obstructed by non-motorised vehicles.

Reason: In the interests if highway safety in accordance with Policy TR3.

Condition

No development shall take place until a detailed Construction Traffic Management Plan is submitted for the written approval of the Local Planning Authority and thereafter to be implemented in full and as agreed.

Reason: In the interests if highway safety in accordance with Policy TR3.

Condition

Prior to the commencement of development, a scheme for refuse storage and collection shall be submitted to the written approval of the Local Planning Authority. Thereafter, the scheme shall be implemented in accordance with the approved details prior to first use of the development hereby approved.

Reason: In the interests if highway safety in accordance with Policy TR3.

Condition

Before the windows and doors hereby approved are installed, details of their material, design, specification, method of opening, method of fixing and finish, in the form of drawings and sections of no less than 1:20 scale, shall be submitted to and agreed in writing by the Local Planning Authority. The development shall be carried out only in accordance with the agreed details.

Reason: To ensure the development preserves the character and appearance of the Conservation Area in accordance with Policy EQ1 of the LDP.

Condition

Before any construction occurs above damp-proof course (DPC) level, samples, or detailed specifications of all external materials to be used on the development hereby permitted shall be submitted to and agreed in writing by the Local Planning Authority. The development shall be carried out only in accordance with the agreed materials.

Reason: To ensure the development preserves the character and appearance of the Conservation Area in accordance with Policy EQ1 of the LDP.

Condition

Before the render hereby permitted is applied, a sample panel of all new render to be used shall be provided on site, showing the proposed render mix and final surface texture/finish/colour, and shall be agreed in writing by the Local Planning Authority. The development shall only be carried out in accordance with the approved sample panel.

Reason: To ensure the development preserves the character and appearance of the Conservation Area in accordance with Policy EQ1 of the LDP.

Condition 12 - Amend to read as follows:

Works shall be undertaken strictly in accordance with the following documents:

- Bat Survey Report received 23/12/2021
- Ecological Appraisal Report received 23/12/2021
- Landscape Maintenance and Management Plan received 14/11/2023

Reason: In the interest of protected species and biodiversity in accordance with Policy SP14 and EQ4 of the LDP.

Conclusion

The site is a deteriorating commercial unit which is now within the Carmarthen Conservation Area. Redevelopment would remove a building which is at odds with the residential character of its surroundings and provide 48 affordable units for the over 55s. Whilst there is concern over some detailed aspects of the scheme, on balance the character and appearance of the conservation area will be preserved and enhanced so the recommendation remains approval.

Application No	PL/04799
Proposal	Relocation of existing vehicular / roadway automatic gateway and access control panel with associated fencing and removal of pedestrian gate
Location	Land to the South of NOS 175 and 162, Pentre Nicklaus Village, Llanelli, SA15 2DF

Details

Additional Representation

A further letter of representation has been received from a firm of solicitors, making further representations on behalf of two of their clients. The letter is titled "Proposed Claim for Judicial Review", but as no resolution has been made, or decision notice issued on the planning application such a representation is premature. To further clarify and inform members on this application, the following comments are provided to supplement the principal report, as well as address the elaborated objections.

The proposed repositioning of the gate further along Cockle Pickers Way would be secured by compliance with the submitted plans, as recently updated under Proposed Plan and Elevation Drawing No. 2143 – 04 (Rev. C). As already acknowledged, the pedestrian gate has been used by the public to access the private section of road forming part of Cockle Pickers Way.

On the issue of noise raised concerning the existing gate opening mechanism. As observed by the case officer in the course of visiting the site, the noise generated is both low level, of a short duration of time, and infrequent. In the context of any attendant motor vehicle engine noise the mechanism does not constitute an unacceptable noise impact. The proposal complies with LDP Policy GP1 - *Sustainability and High Quality Design*, including subparagraph (d) which requires that development should not have "a significant impact on the amenity of adjacent land uses, properties, residents or the community".

Regarding the further remarks raised concerning highway safety, it is acknowledged that the planning permission granted mistakenly approved the gate on an adopted highway, due to the relevant highway classification plans not having been updated at the time. The Council, as highways authority (the Highways & Transportation Service), has engaged in a protracted course of correspondence with the applicant to resolve the presence of the gate on the adopted highway, and to remove the gate which in its current position represents an obstruction on the highway. Despite exploring various options, inclusive of trying to have the respective section of the highway unadopted, the applicants explored different ways of resolving the problem. The current proposal represents a viable and functional resolution to the issue.

Despite demands made by third parties that road safety measures should be incorporated into any conditional recommendation, these are not justified in this instance. As the report before you clarifies, the development does not have any adverse highway safety

implications, and clearly complies with LDP Policies GP1(h), and TR3 – *Highways in Development - Design Considerations*.

The further representations received claiming a public right of access via the existing gate, overlaps with an application made to the Council as highways authority for a Definitive Map Modification Order ('DMMO") to include in the Definitive Map and Statement a public right of way by foot along Cockle Pickers Way, including through the application site. It would be inappropriate for the Council as planning authority, considering this application for planning permission, to prejudge or interfere with the outcome of the DMMO application: moreover, the Planning Committee has no jurisdiction to determine the existence or otherwise of disputed rights of way. The DMMO application is at a very early stage, having been submitted on 14 November 2023, and is subject to a specific statutory procedure suited to the determination of disputed issues of fact and law, unlike the determination of planning applications, which is not designed for such purposes. Issues raised by consultees about the potential existence of a public right of way on the site are therefore most appropriately dealt with through the separate statutory mechanism offered by the DMMO application.

As it stands therefore, there is no public right of way across the application site established in a manner recognised by law. Welsh Government – Technical Advice Note (TAN) 16 *Sport, Recreation and Open Space* paragraph 3.41 states that "Public rights of way should be protected, and information about them, shown on Definitive Maps and statements, should be considered when assessing applications for planning permission." In this case, because there is no established right of way shown on the Definitive Map and statement, there is no information to consider in this respect.

In the event that such a DMMO application were to be successful in the future, the existence of a public right of way across the application site would not negate a landowner's ability to erect means of enclosure on their land: the landowner would however be required to accommodate that public right of way by not obstructing it. Whether or not a fence or gate in this location may constitute such an obstruction in the future, and what to do about such an obstruction would be considered by the Council as highway authority, which has statutory powers to address such obstructions.

Accordingly, whilst the existence of the DMMO application could in principle be a material consideration which the Council as local planning authority could lawfully take into account in the determination of a planning application. In this case, and in the circumstances set out above neither the existence of the DMMO application, nor the representations which overlap with the content of the application provide any reason why planning permission should not be granted.

The existing footpath that leads from Cockle Pickers Way to the Millenium Coastal Path (MCP) and beach safeguards the accessibility of this recreational asset. While the precise status of this path is not known, it is plainly well-used, maintained with surfacing and benches, and it connects into the public way along the Wales Coastal Path. The development therefore complies with Policy REC 1 *Protection of Open Space*.

Revised Plan

Subsequent to the writing of the report for this planning application, the Place & Sustainability Service (P&SS) has received an amended plan removing the previously illustrated section of proposed fencing shown on the Western flanking verge to the

highway. Such a revised omission removes any potential conflict with the relevant Hedgerow Regulations. The relevant condition contained in the report is hereby amended:

Amended Condition(s)

Condition 2

The development hereby permitted shall be carried out strictly in accordance with the details shown on the following plan:-

- Location Plan 1:1250 scale and Site Plan 1:500 scale (drawing no. 05 Rev B);
- Proposed Site Plan 1:200 scale (drawing no. 06 Rev. B);

Received 27 January 2023

- Existing Location Plan 1:1250 scale and Site Plan 1:500 scale (drawing no. 01 Rev A);
- Existing Site Plan 1:200 scale (drawing no. 02);
- Existing Site Plan 1:50 scale and existing Gate Elevation Plan 1:20 scale (drawing no. 03 Rev. A);
- Proposed Site and Location Plan drawing no. 2143 05;
- Proposed Site Plan drawing no. 2143 06;
- Background to the Application;

Received 29 September 2023;

• Proposed Plan and Elevation Plan - 1:50 & 1:20 scale, (drawing no. 2143 - 04 Rev. C);

Received 14 December 2023:

Reason:

In the interests of visual amenity and to confirm the extent of the permission.

Y Pwyllgor Cynllunio / Planning Committee

19/12/2023

Lle a Chynaliadwyedd - Y Gwasanaethau Cynllunio Place and Sustainability - Planning Services

Lle a Seilwaith | Place and Infrastructure





Y Pwyllgor Cynllunio Planning Committee

Ceisiadau yr argymhellir eu bod yn cael eu cymeradwyo

Applications recommended for approval





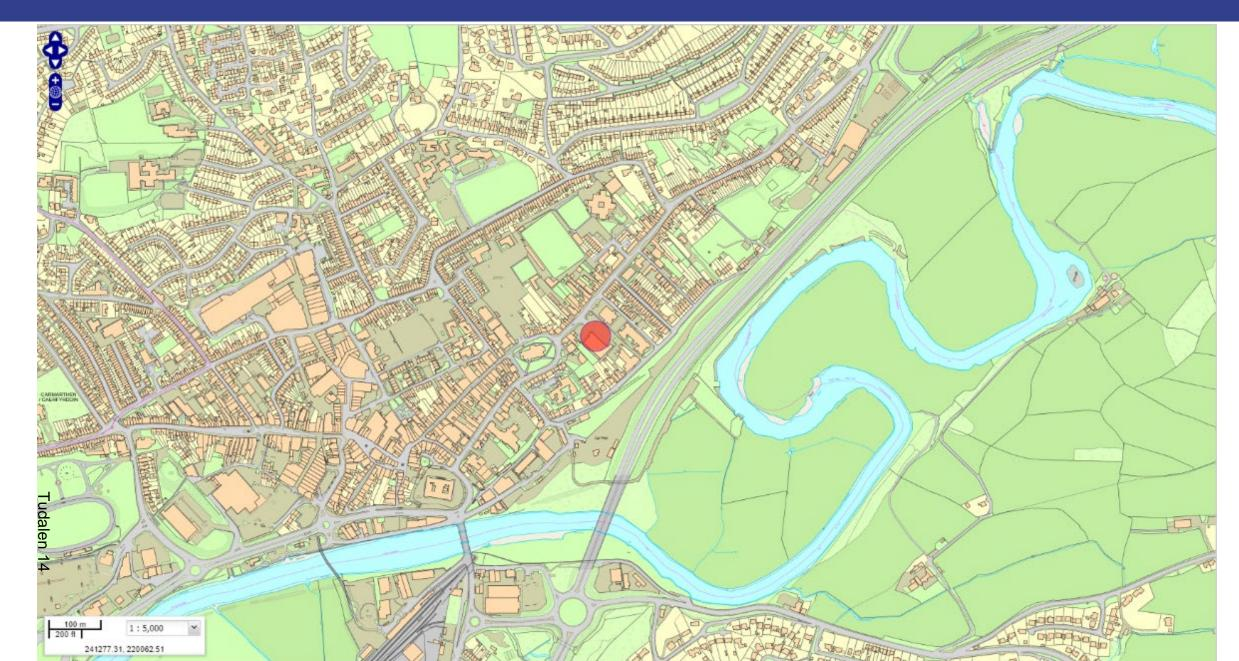
Gary Glenister

Lle a Chynaliadwyedd - Y Gwasanaethau Cynllunio Place and Sustainability - Planning Services

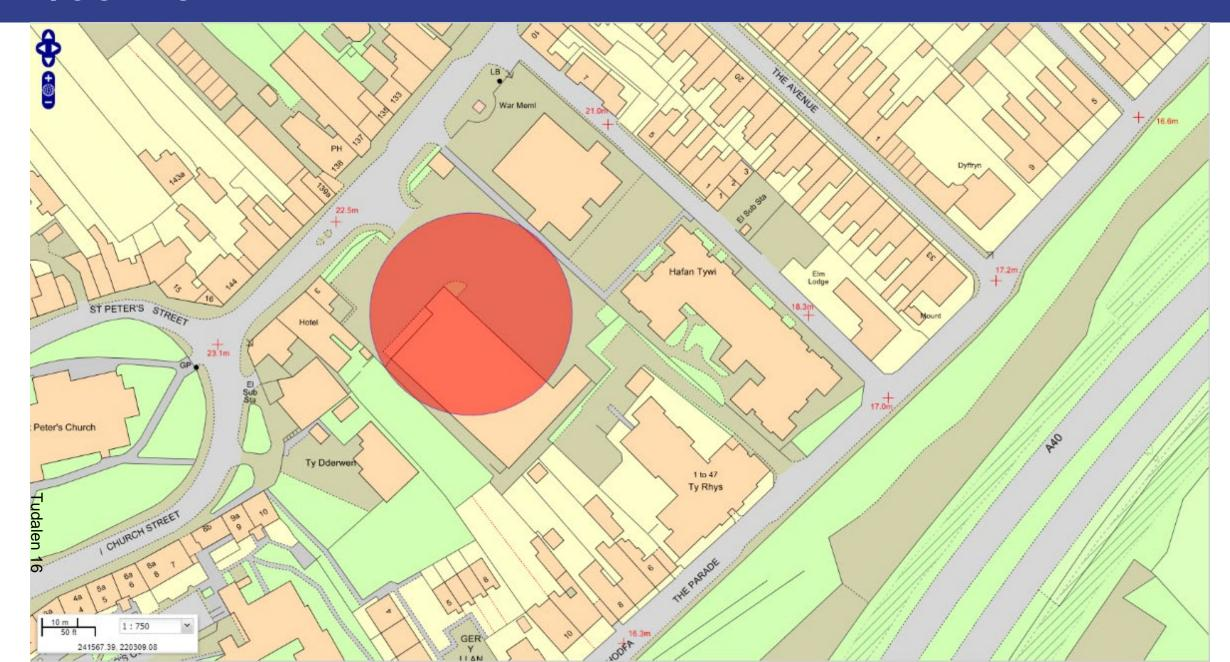
Lle a Seilwaith | Place and Infrastructure




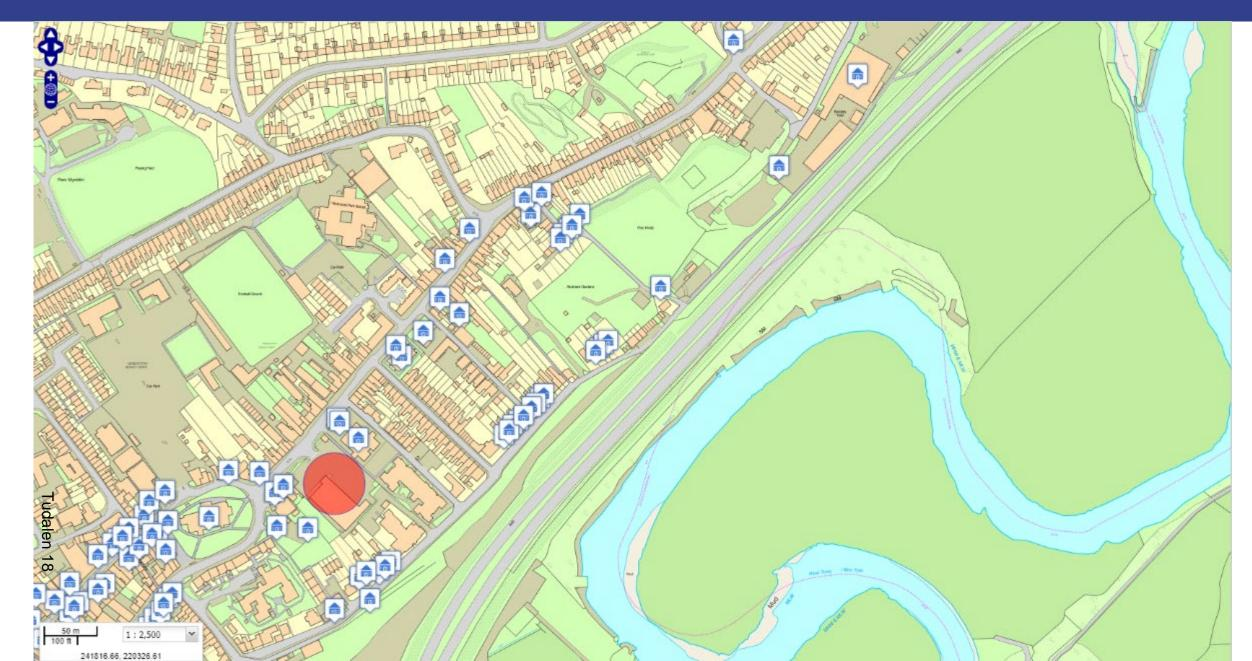


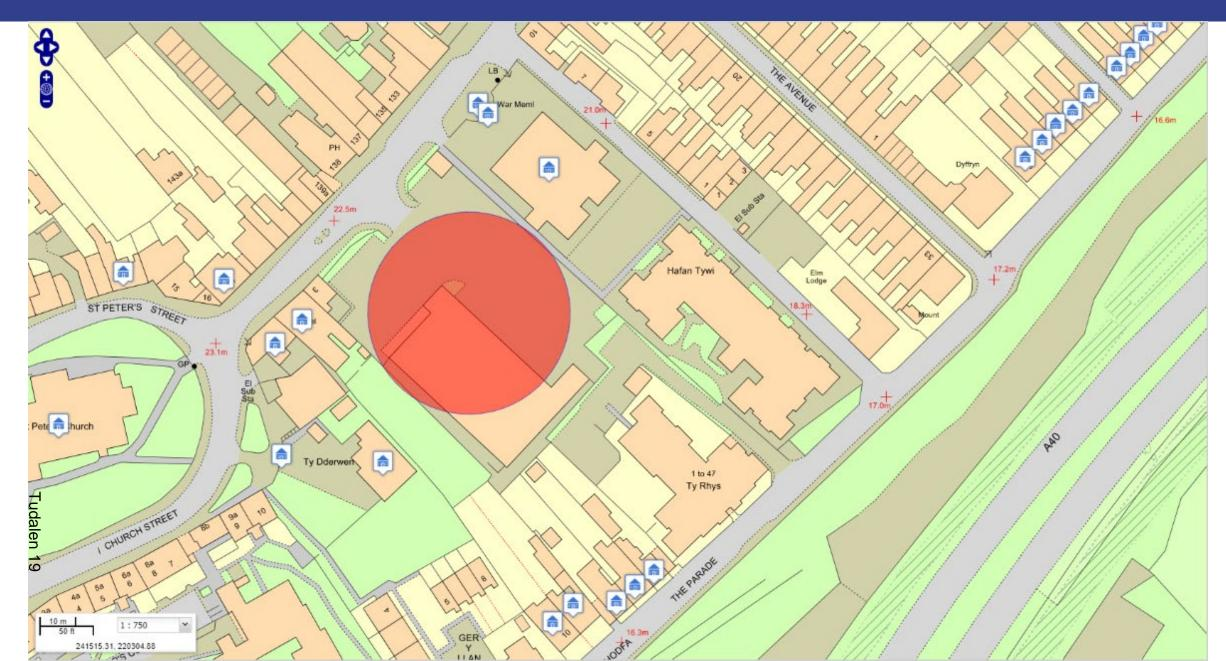


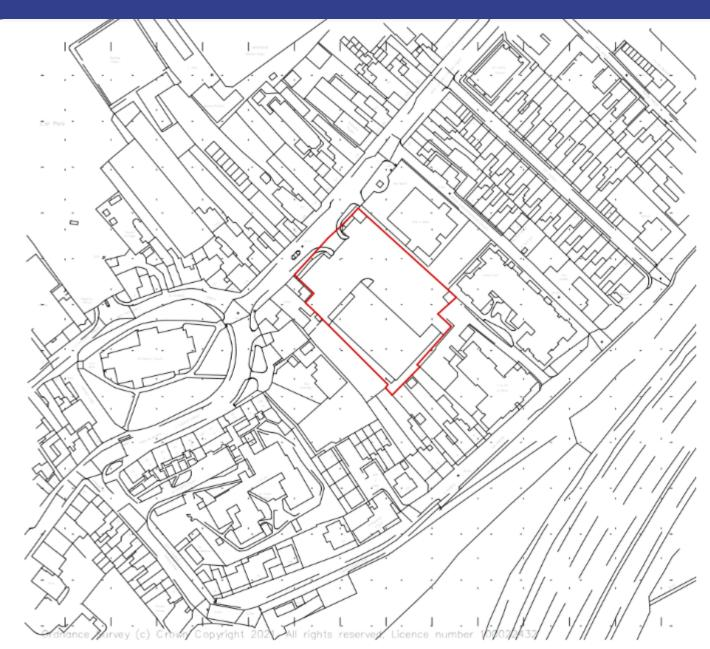














_	denotes Site Boundary
	wnership boundaries to ed by client.

Rev.	Description	Drawn		
P1	Pretminary issue.	DT	DT	14.10.21
P2	Issued for Approval.	HJ	DT	15.12.21
P3	Re-issued for Approval.	HJ	DT	20.12.21

FOR APPROVAL



22 Cathedral Road Cardiff CF11 9LJ

t. 029 2030 9010 info@pentan.co.uk

Priory Street, Carmarthen

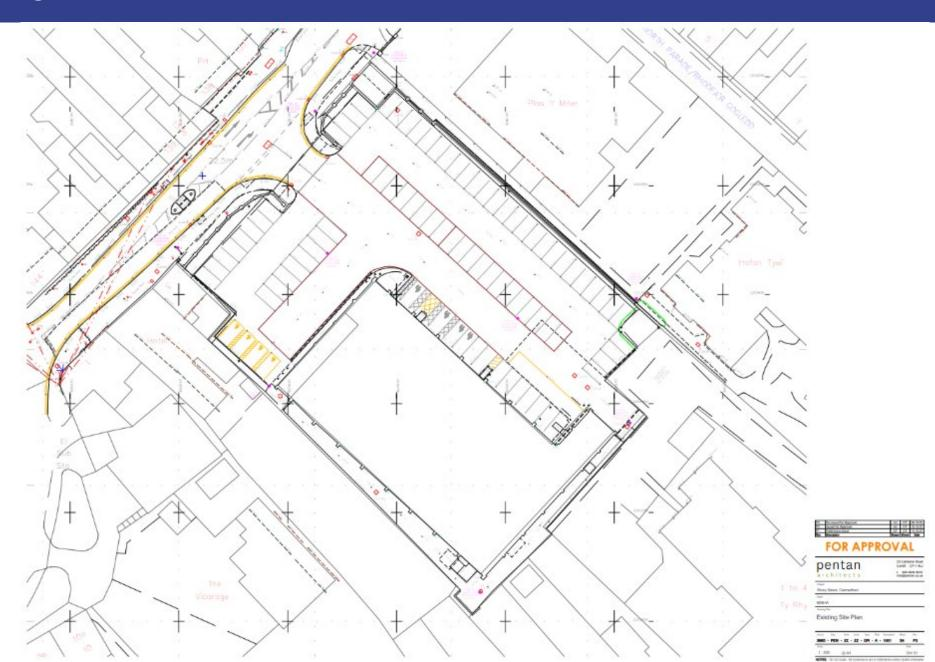
nory offeri, Currier

WWHA

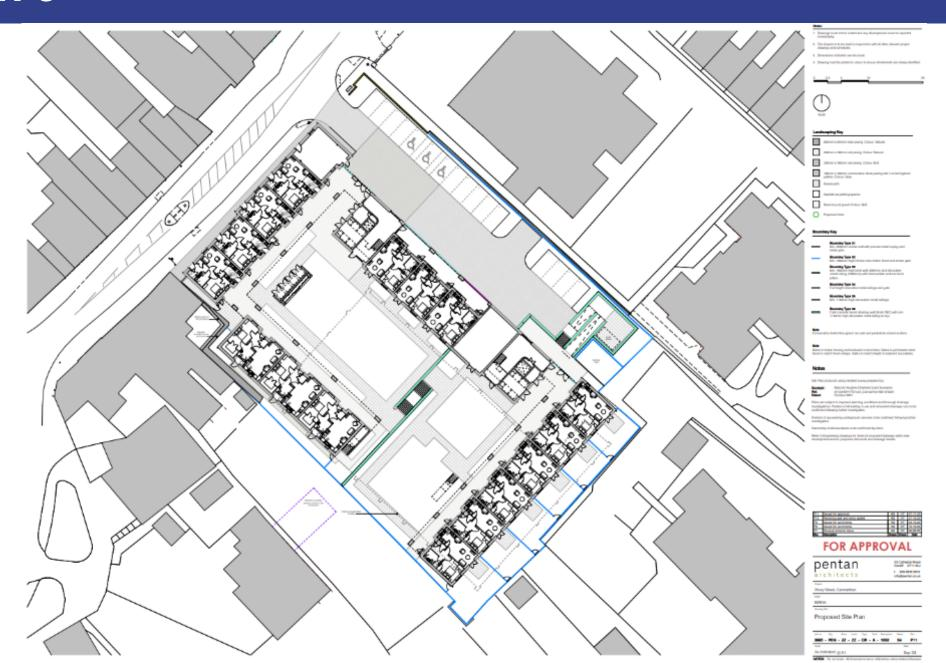
Site Location Plan

Job no.	Oig.	Zone	Leyel	Type	Picke	Description	2840.9	Rev.
3995 -	PEN	. ZZ .	ZZ -	DR -	Α.	1000	S4	P3
Snalo							Dut	
1:125	0	@ A3					0	:t '21

Tudalen 20



Tudalen 21



udalen 22



Building 1 Elevation A



Building 1 Elevation B



Building 1 Elevation C



Building 1 Elevation D



Bevation Material Kay

Secretario per para seria.

Secretary of the Secretary of This is a secretary of the Secretary of the

State Super Each Middley of State (PEC), in constited will be for the State (PEC).

The side a control of the Control of the

Provide contribution participate and participa

Windows and St

Minima

Total windows in Front State St. Policy windows generally, Comer Std.

Securitors

Singular Indian Science Prop. Street vol., Comp. (MC). Surgicular of these artifact aroun (McCore), Comp. (MC. MC) Sourcedonial Science (Serv.)

Record.

District State

Manual other spire of fell manual energy rate greatery. Committed Manual other with contract strate factor, and property Price. Spiret only, 5 Mar.

Retroit

Sings po terraces Sides TRC

bonete Gode

for cut code through whiches the pulls given hillion the leader different A. Calcar MC.

PG har pith invalidations and remove appropriate point, C

Ratings & Garage Structure

Professional San efficience continues and

	Several Scrippinson.	140	.or	Def. 11A
AL.	Plant and electrons grated by somewi-	865	12.	24.41.2
či.	MANUAL MODERN.	100	65	11.754
4	Biffger, bith blood for Type Contract Surroute descripts where imming passence probles.	FA.	or	-
			-	

FOR APPROVAL

pentan

CHRE CHIE

Correction

Diny Steel Correction

Building 1 Elevations

2004 - PEN - 27 - 27 - DR - A - 2004 - Sa - PS

Tudalen 23



Building 2 Elevation A.



Building 2 Elevation B





Building 2 Sevetion D



Septid red ratios drovings in 1980; it animal removals before the page 1980; it animal removals

ĸ.	Speed To Approved	100	111	BF II B
4	Contact Street, and the local Control of the Contro	2	쓔	1719.25
ing .	Bulliagner and assessed that Type C reduced Securities and the Committee of the Committ	74	11	1400.00
ĸ.	Speed to approved	100	THE.	20.00
-	Transport Control of the Control of	=	Sec.	Time .

FOR APPROVAL



Building 2 Elevations



Building 3 Elevation A



Building 3 Elevation B









Building 3 Elevation D









pentan

Building 3 Elevations

MR . No . 27 . 27 . 100 . 4 . MR . 45 . PO

Tudalen 25



Building 4 Elevation A



Building 4 Elevation C



Building 4 Elevation B



Building 4 Elevation D



-

Single of the state of the stat

Supramination has specified and incommodify pera. Subject mode.

Section come laborated processings in (FIC) in the Section of the best facility coins, facility mode

And the second state alreading actions upon to (FIE) at a redshift and the second parts. More as come

Property and references and many plant, Protect to detail of all of before these

Westween and St.

Strategy.

Trible shipped to Providencing Color MC. Philosophysical printing Color MC. Communication conferes.

Severitori

regular tritler cook restroy breat you. Color TMC. conjustes with to all from drone. (Editional Storae TMC. CC. sturms have been Color TMC.

Parties .

herackee

anus aprium Pril faut au vege singrissay, filmu (b) puntan erflusted inter lauts autwepti Prily Brei en, Gras

Tertox

Single placements of the PRO

Personal Backs

Cell risk (more bendon an drey the palls patro billion 19 Strates (finance I), Selaw WG.

Sec and the second section on the feet feet feet of

beings & favory bruness

_

Secure areast ferroms and have up to be consequent, feat and not transfer to accounting to be to down.

Notice coming but all total countries reading

100	Security of the second	100	ж.	DE 11 16
4	Purchasing and in poster.	His	OF.	24, 5, 13
0	Burkgroy brisk about File Type of creased Knowner (Emrigger, abline Cymrine) assertation branches	in	DF	MIR
-	SANCE MICHAEL	ď.	Š.	24.4

FOR APPROVAL

pentan

ny Sinsi, Careather

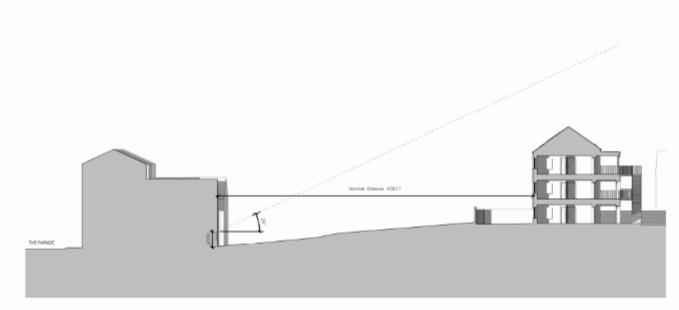
many its

Building 4 Elevations

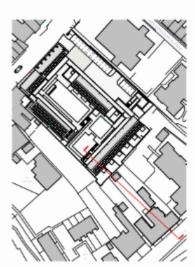
200 - FER - 22 - 22 - 21 - A - 2007 24 FR

201 - 201 -





Section Through 7 The Parade



Section Location

Miller

- Drawings must not be scaled and any discrepancies must be reported innectable.
- The drawing is to be read in conjunction with all other relevant project drawings and exhebition.
- Dimensions indicated are structural.
- 4. Drawing must be printed in colour to crown all dismorts are clearly identified.



FOR APPROVAL

pentan

22 Cathedral Road Cardiff CF11 9LJ L 029 2850 9810 info@partan.co.sk

Priory Street, Cormorthen

1

WWHA

Description.

Section Through No. 7 The Parade

indicated @ A2 No

Tudalen 27





















Tudalen 36































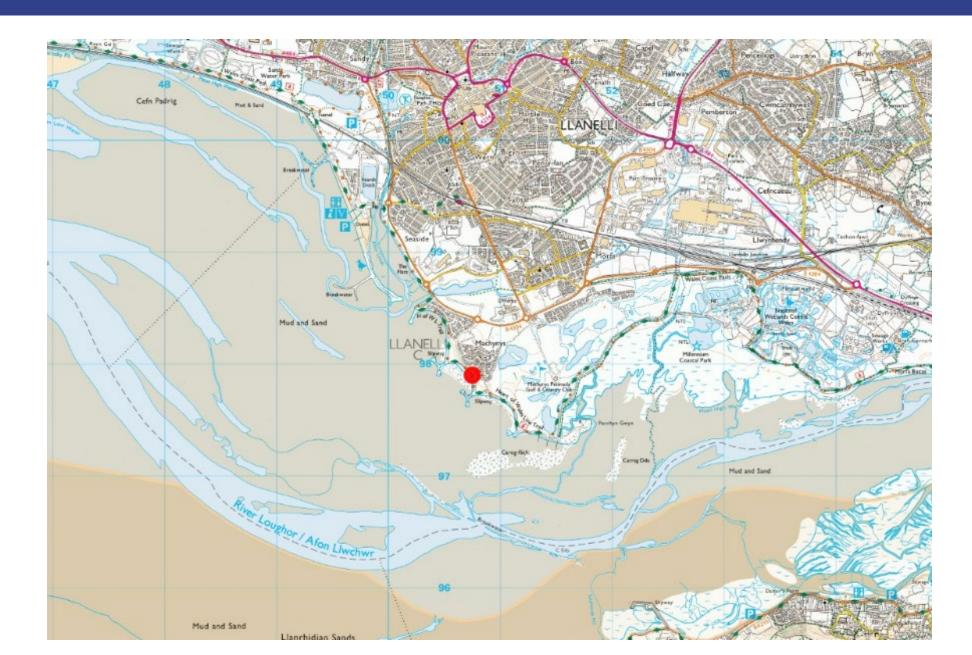
John L J Thomas


Lle a Chynaliadwyedd - Y Gwasanaethau Cynllunio Place and Sustainability - Planning Services

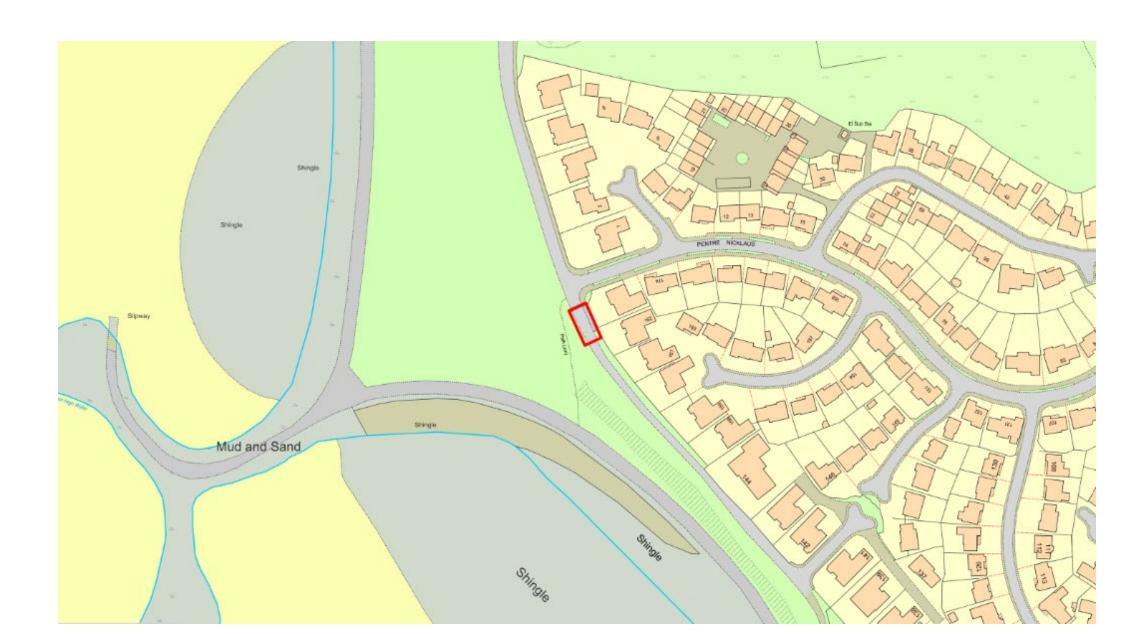
Lle a Seilwaith | Place and Infrastructure

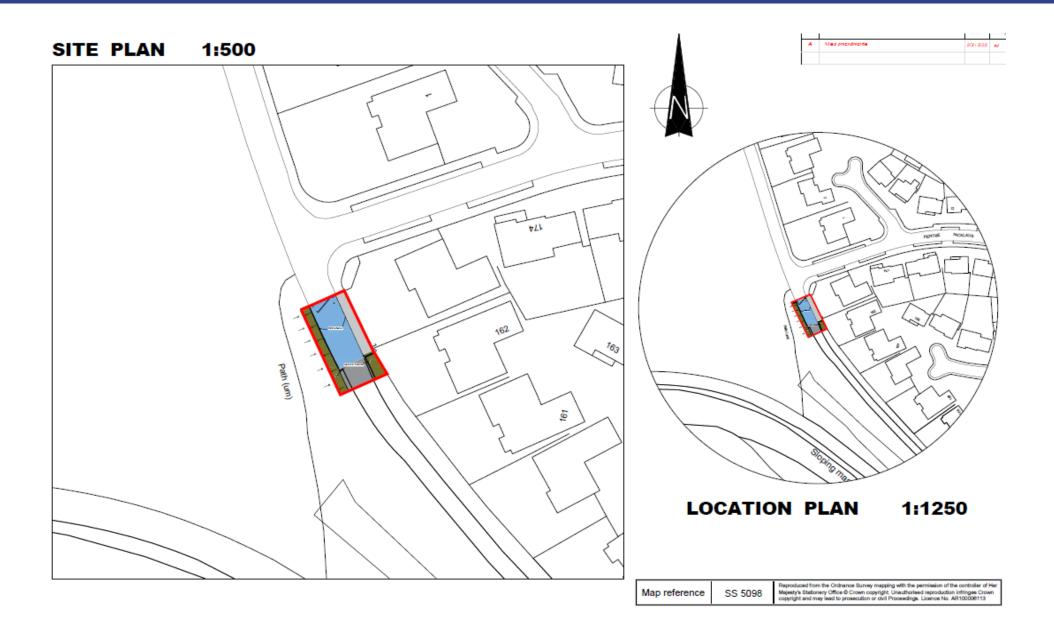


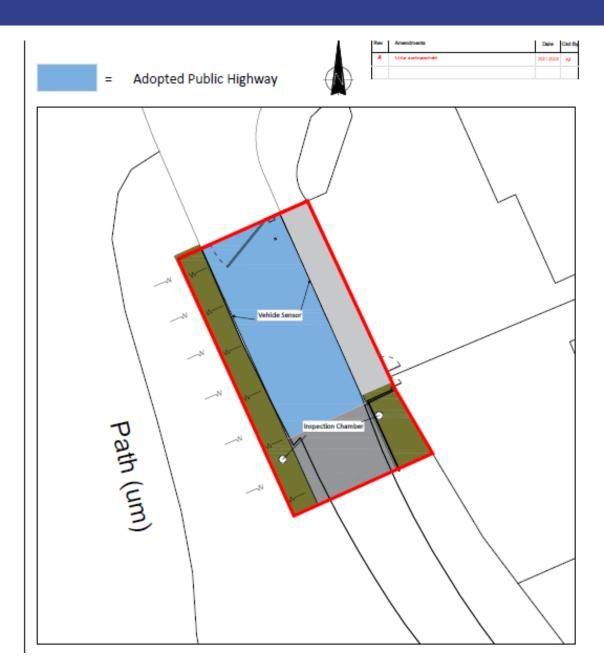






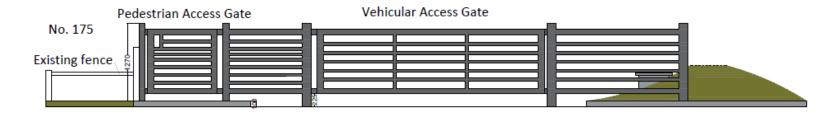




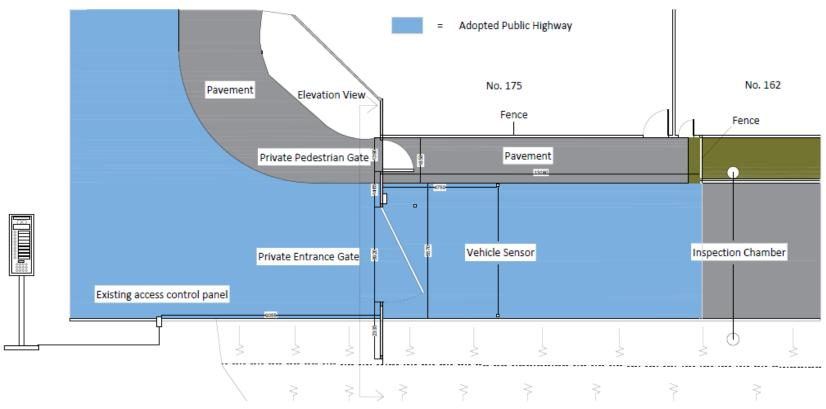


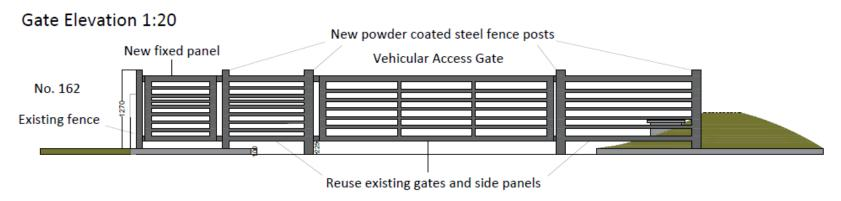


Gate Elevation 1:20

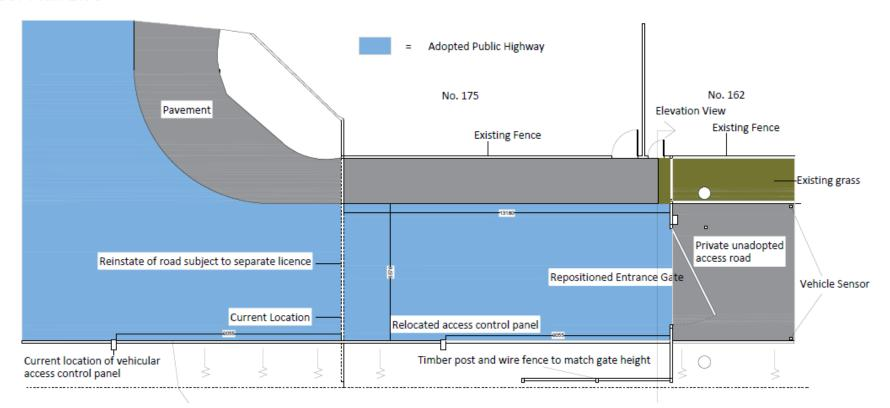


Floor Plan 1:50






Floor Plan 1:50


























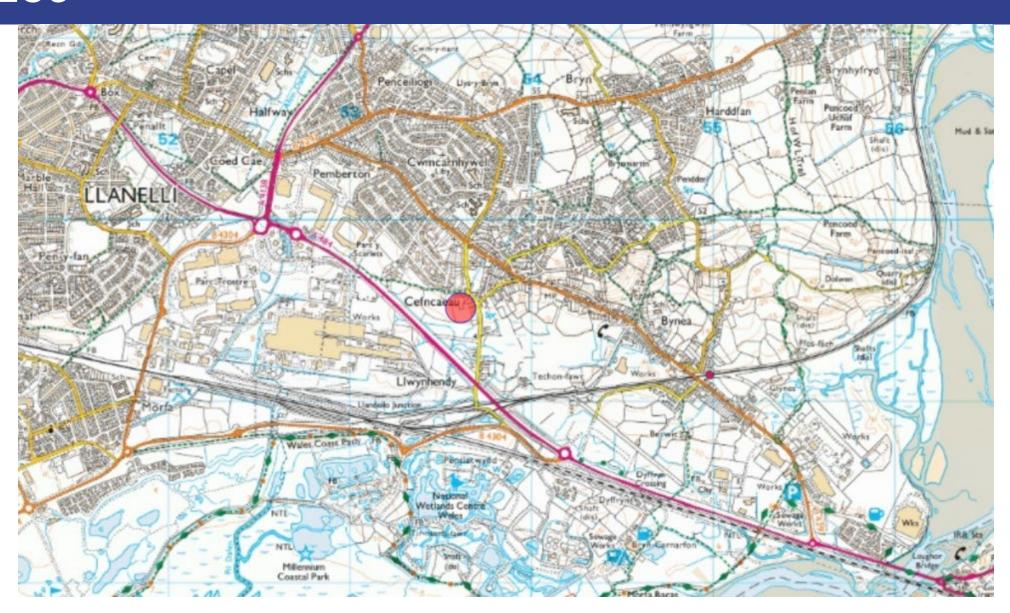
Hugh Towns

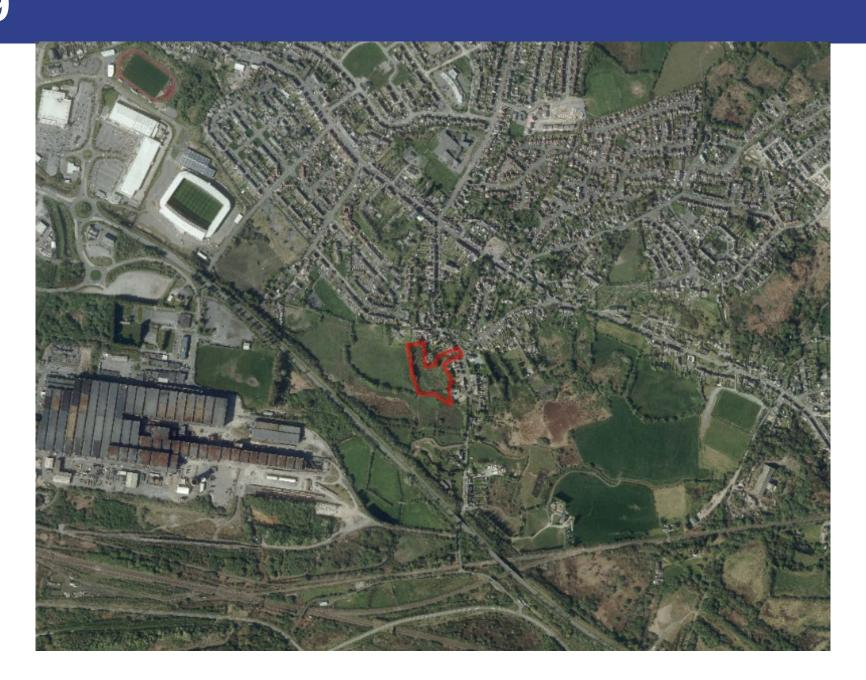
Lle a Chynaliadwyedd - Y Gwasanaethau Cynllunio Place and Sustainability - Planning Services

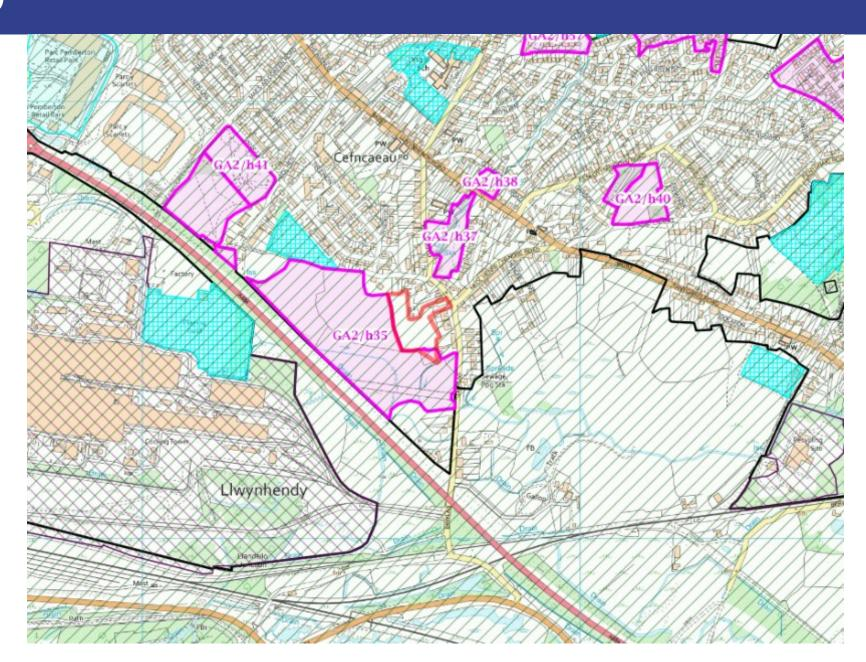
Lle a Seilwaith | Place and Infrastructure













Accomodation Schedule					
House Name	Code	Bed s	(NIA) ft²	No of Units	Total Area
Open Market Units					
Penrhos	PEN	4	1472	3	4416
Cennen	CEN	4	1545	3	4635
Oxwich	OXW	4	1614	1	1614
Caernarfon	CAE	4	1943	3	5829
Sub Total				10	16494
Affordable Units					
2 Bed WDQR	4P2B	2	854	2	1708
Sub Total				2	18202
Total				12	16494

- 5 Surface water dich added to the South of the site. Piol 3 25:10.25 rear boundary treatments revised to 1.5m hit is miss fence.
 4 Piol 3 type change. DOWN easement note added. 07.07.23
 3 Further rear greaten amendments to Piols 2.6.3. Revised 20.65.23 biorretimion areas. Littles the nurvey imported in Allonor syout healths to accommodate the time RPAs.
 2 Rear gasters amendments to Piols 2.6.3. informan lears 20.65.23
- 2 Rear garden amendments to Plots 2 & 3. Informal rear garden hatch added. Plot 11 handed.
 1 H Tootgrits updated. Red line boundary amendments. 25.04.23 REV. DESCRIPTION DATE

Morganstone

Parc Gitto, Llanelli.

DRAWING TITLE

Planning Layout

lanning Layout

| SCALE @A2 | DATE | DRAWN BY | 1:500 | April '23 | KE | JOB NO. | DRAWNNO NO. | REVISION | 2017 | PL-01 | 5



10 Gold Tops Newport NP20 4PH

t. 01633 844970 e. info@hammond-ltd.co.uk

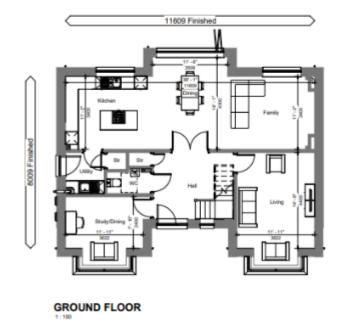
WWW.hammond-itd.co.uk

Hammond Architectural Limited 20
gured dimensions must be taken in preference to scaled dimensions and
screpancies are to be referred to Hammond Architectural Lid. Contrac

PL/06289 - Caernarfon - Plots 1, 3 & 9



PL/06289 - Caernarfon





FIRST FLOOR

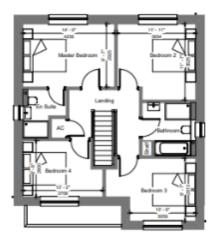
PL/06289 - Penrhos - Plots 2, 6 & 8



PL/06289 - Penrhos



GROUND FLOOR

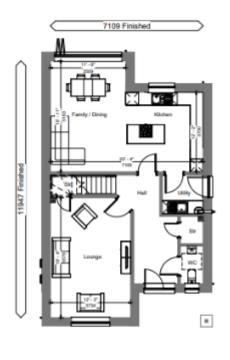


FIRST FLOOR

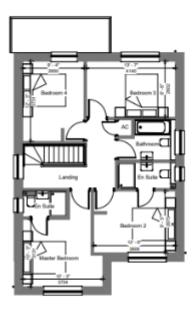
PL/06289 - Cennen - Plots 4, 5 & 7



PL/06289 - Cennen



GROUND FLOOR



FIRST FLOOR

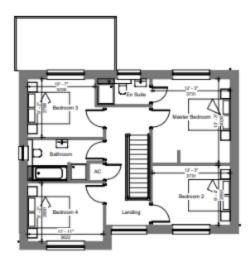
l udalen 82

PL/06289 - Oxwich - Plot 10





GROUND FLOOR



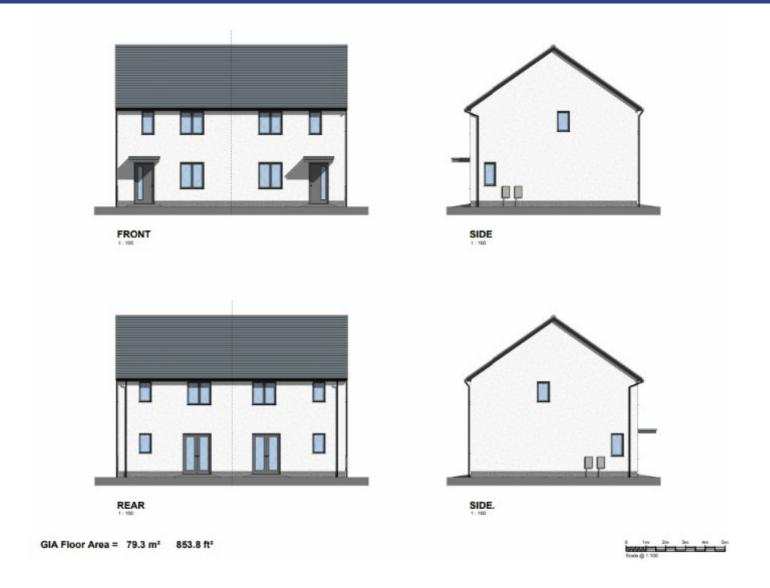
FIRST FLOOR

Tudalen 84

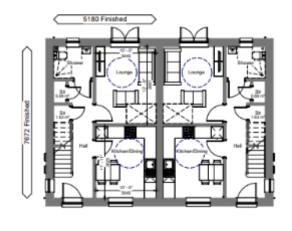
GIA Floor Area = 149.9 m² 1614.0 ft²



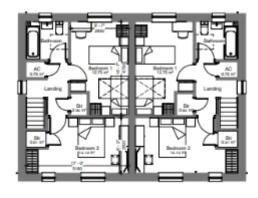
PL/06289 – Affordable Dwellings – Plots 11 & 12



PL/06289 – Affordable Dwellings



GROUND FLOOR



FIRST FLOOR

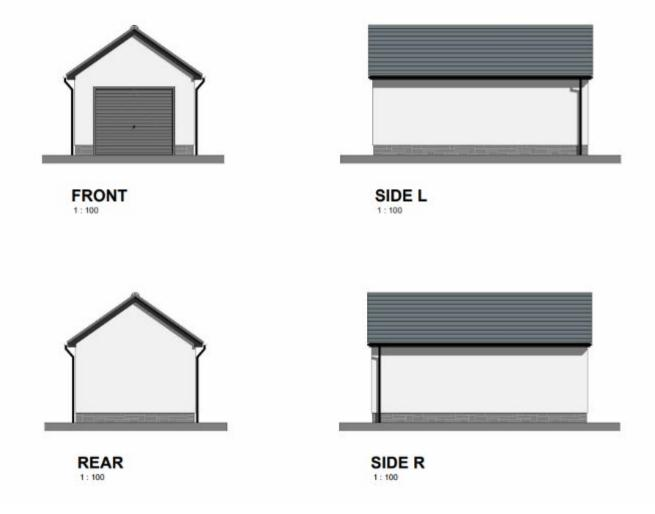
PL/06289 – Double Garage



PL/06289 – Oversize Single Garage – 6.875m x 4.065m



PL/06289 – Single Garage – 6.2m x 3.39m



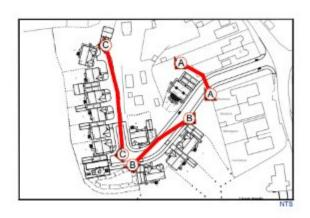
PL/06289 – Street Scene A-A & B-B

Street Scene A-A







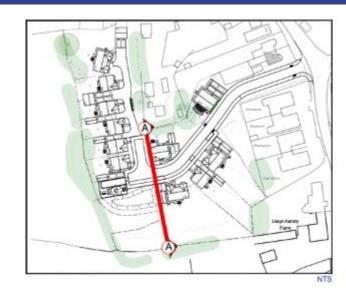


PL/06289 – Street Scene C-C

Street Scene C-C



PL/06289 - Site Section

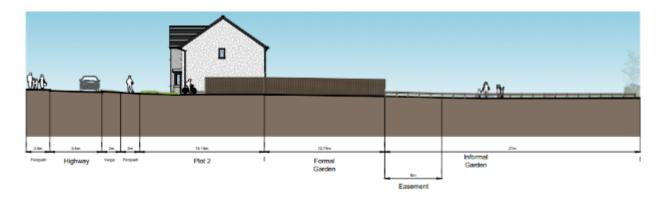


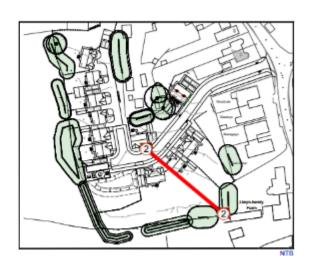
Site Section 1-1



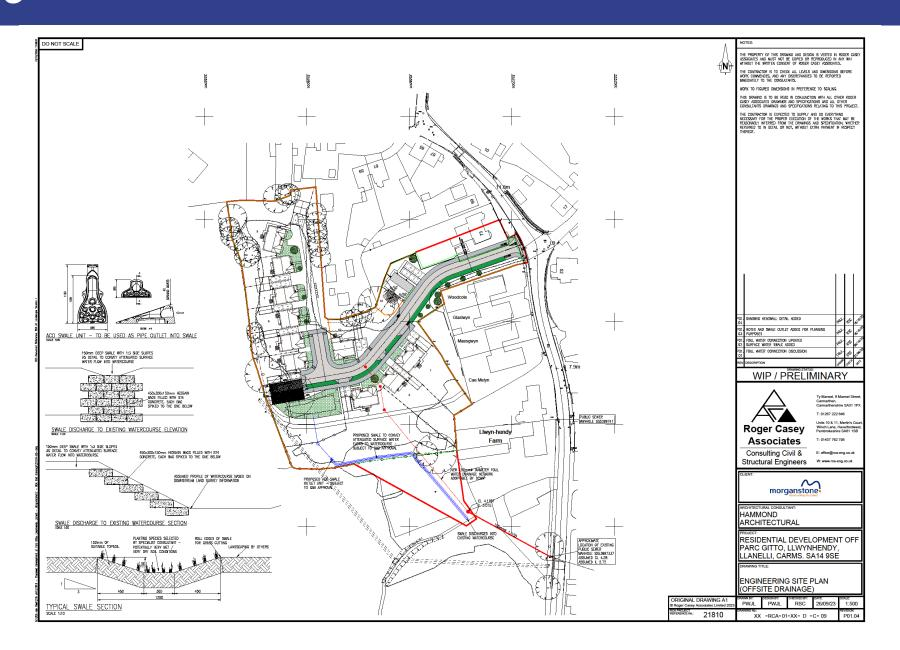
PL/06289 - Site Section


Site Section 2-2































dalen 103














Y Pwyllgor Cynllunio Planning Committee

Ceisiadau yr argymhellir eu bod yn cael eu gwrthod

Applications recommended for refusal





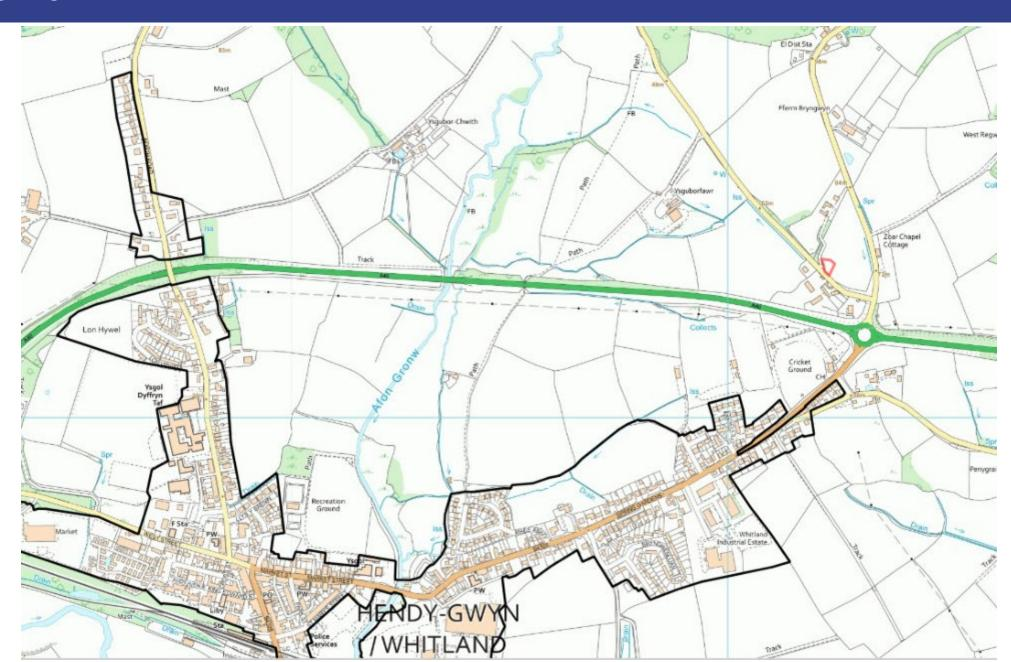
Charlotte Greves


Lle a Chynaliadwyedd - Y Gwasanaethau Cynllunio Place and Sustainability - Planning Services

Lle a Seilwaith | Place and Infrastructure





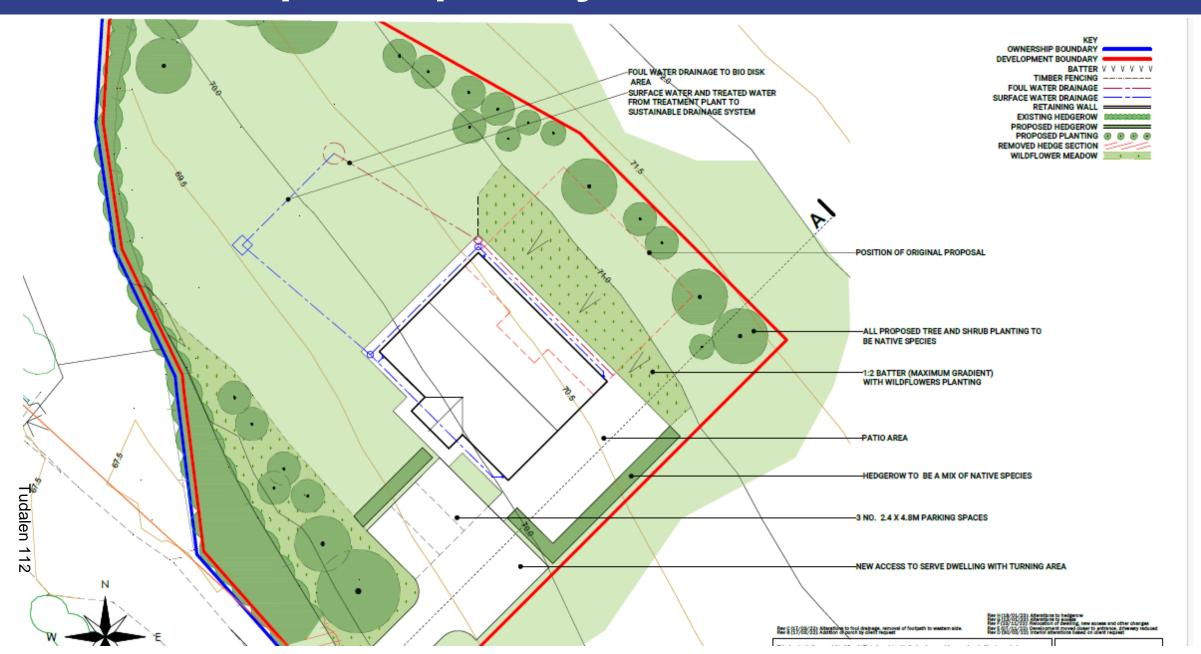




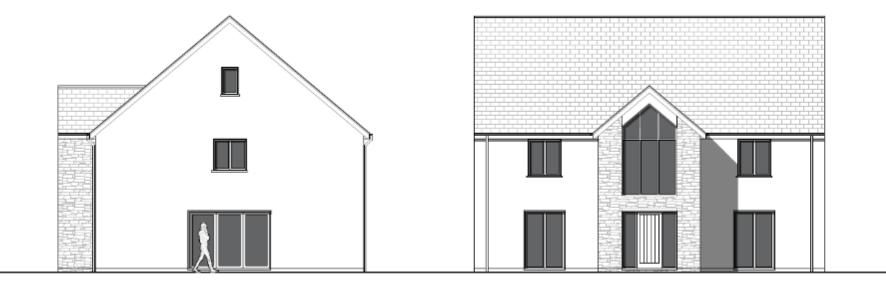
PL/04027 Site Location and Block Plan



PL/04027 Proposed plot layout



PL/04027 Proposed elevation plans



Tudalen 113

SIDE ELEVATION (SE) @ 1/100

FRONT ELEVATION (SW) @ 1/100

PL/04027 Proposed elevation plans



Tudalen 114

SIDE ELEVATION (NW) @ 1/100

REAR ELEVATION (NE) @ 1/100

PL/04027 Proposed floor plans







FIRST FLOOR PLAN @ 1/100

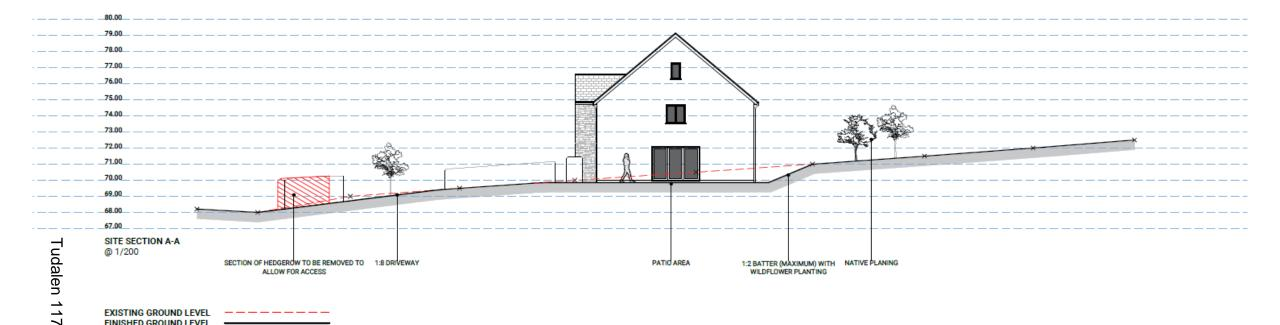
PL/04027 Proposed dwelling section





l udalen 116


PL/04027 Proposed site section


FINISHED GROUND LEVEL




























Diolch | Thank you

sirgar.llyw.cymru

carmarthenshire.gov.wales



Mae'r dudalen hon yn wag yn fwriadol